Texas Groundwater Management: Joint Planning Process

Bill Hutchison, Ph.D., P.E., P.G.

Director, Groundwater Resources

Texas Water Development Board



Texas Groundwater Protection Committee January 19, 2011

Groundwater Management in Texas

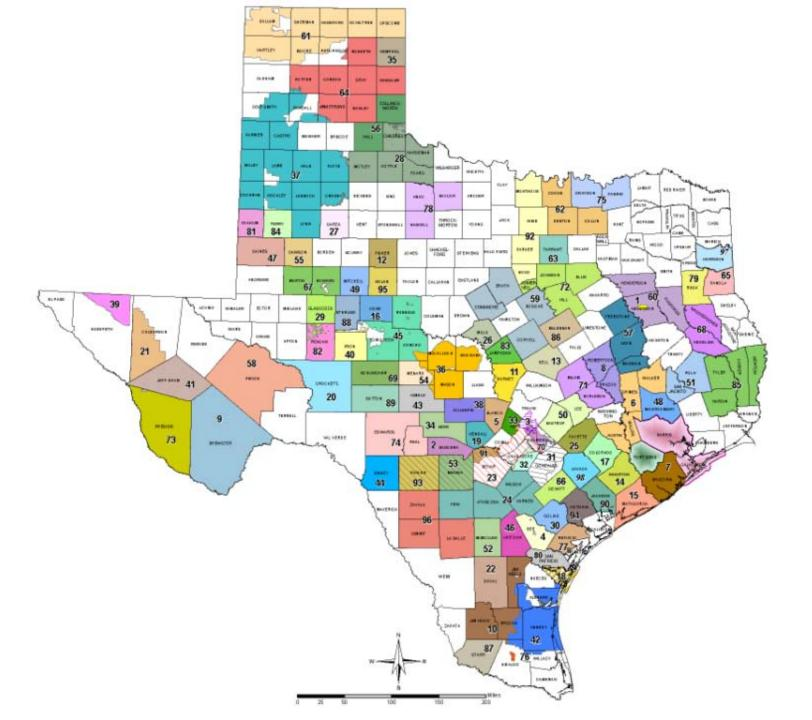
- 1904 Rule of Capture
 - Pumping a well and drying up a neighbors well results in no liability
- 1949 Groundwater Conservation Districts
 - Can alter, modify or discard Rule of Capture
- 1997 SB 1
 - Groundwater Conservation districts are the preferred method of groundwater management

Groundwater Management in Texas

- 2001 Groundwater Management Areas
 - Part of SB 2
- 2005 Joint Planning
 - HB 1763

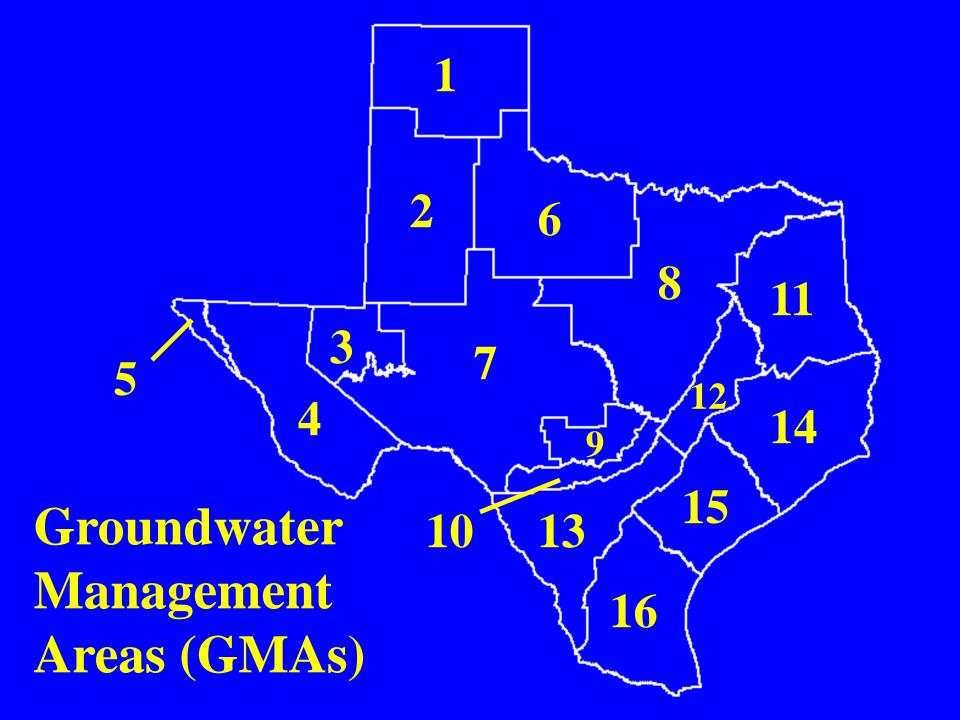
Groundwater Conservation Districts

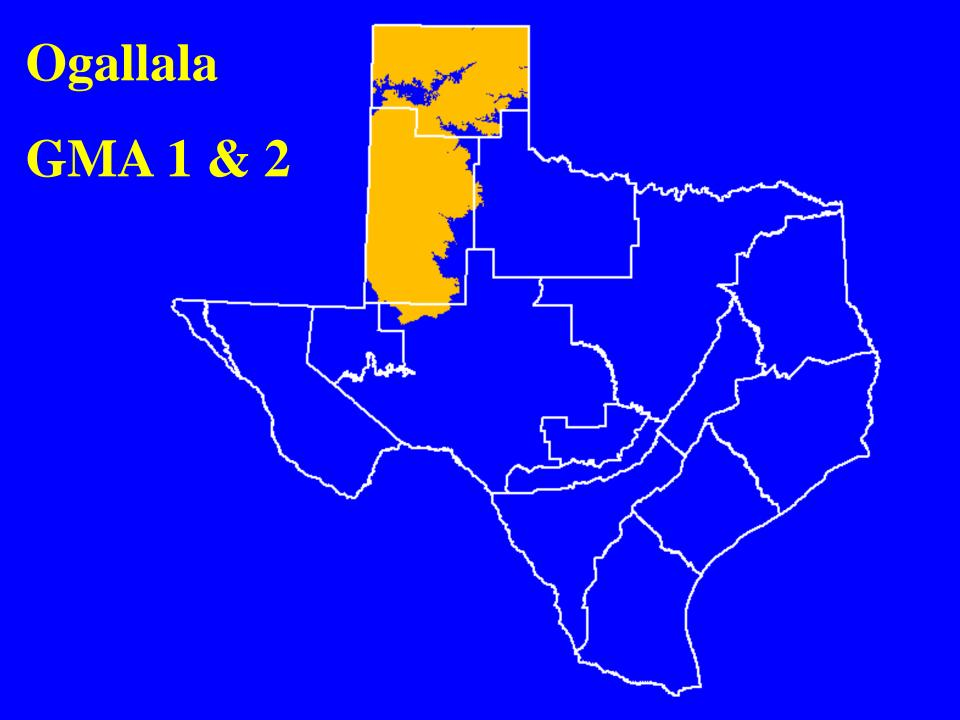
- Local management of groundwater resources
- Preferred method of groundwater management
- Can limit, modify or discard the Rule of Capture
- Currently 96 districts

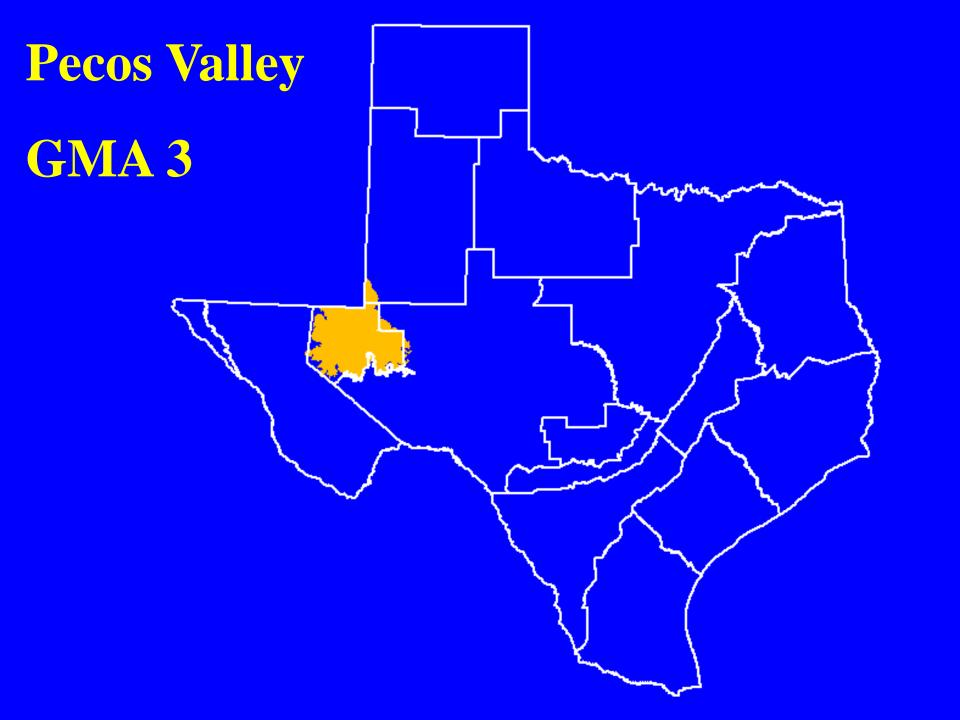


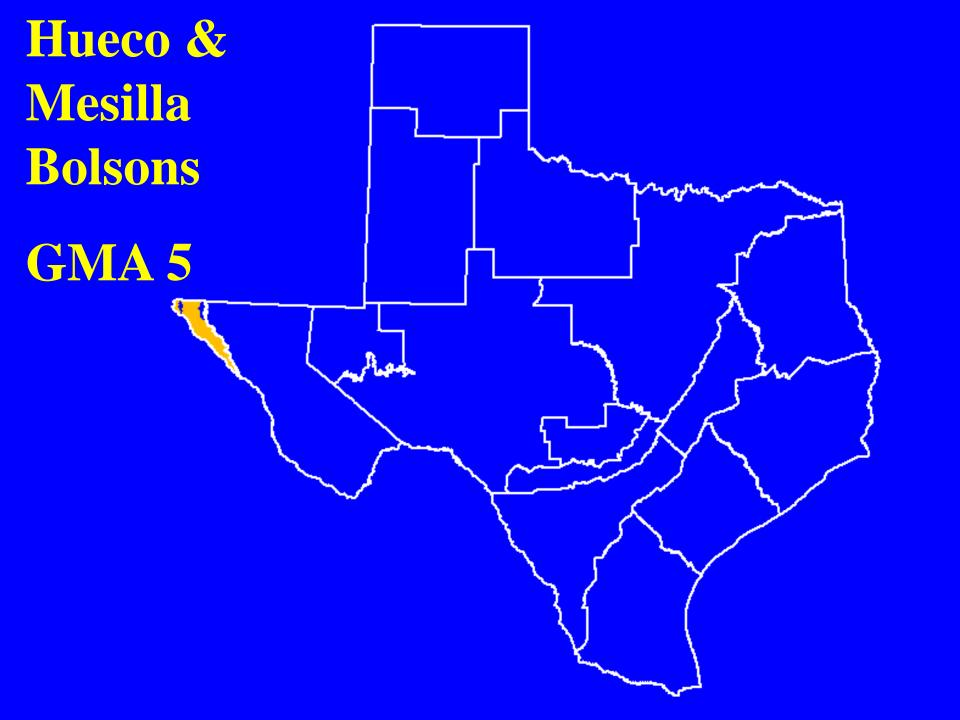
Groundwater Management Areas

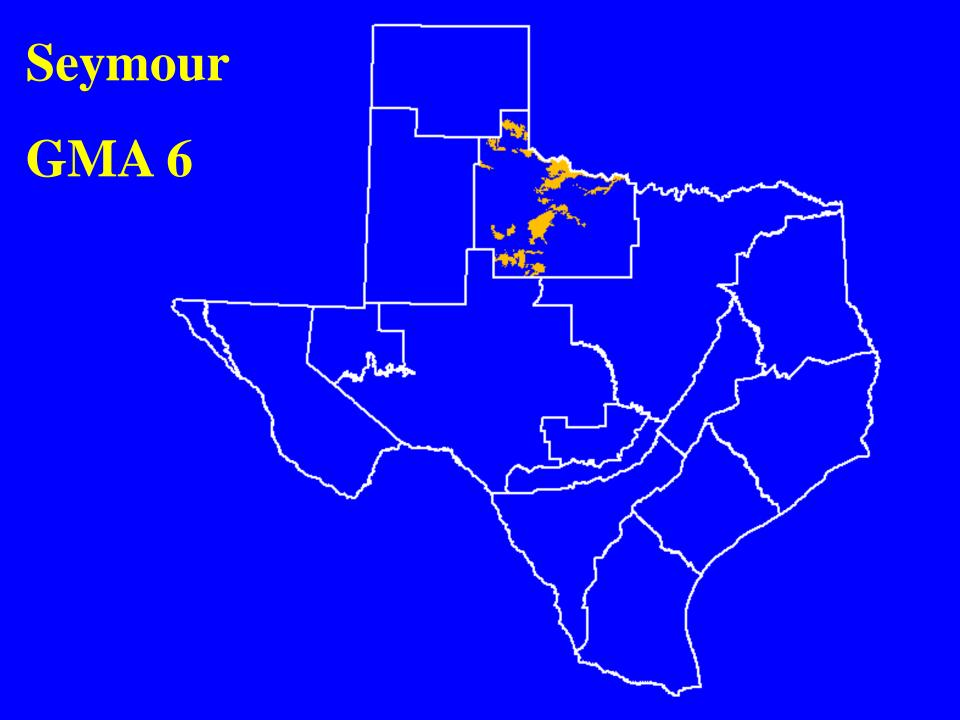
- SB 2 (2001)
 - TWDB designated 16 GMAs
 - Groundwater Conservation Districts (GCD) share management plans
 - Voluntary joint planning (if a GCD called for it)

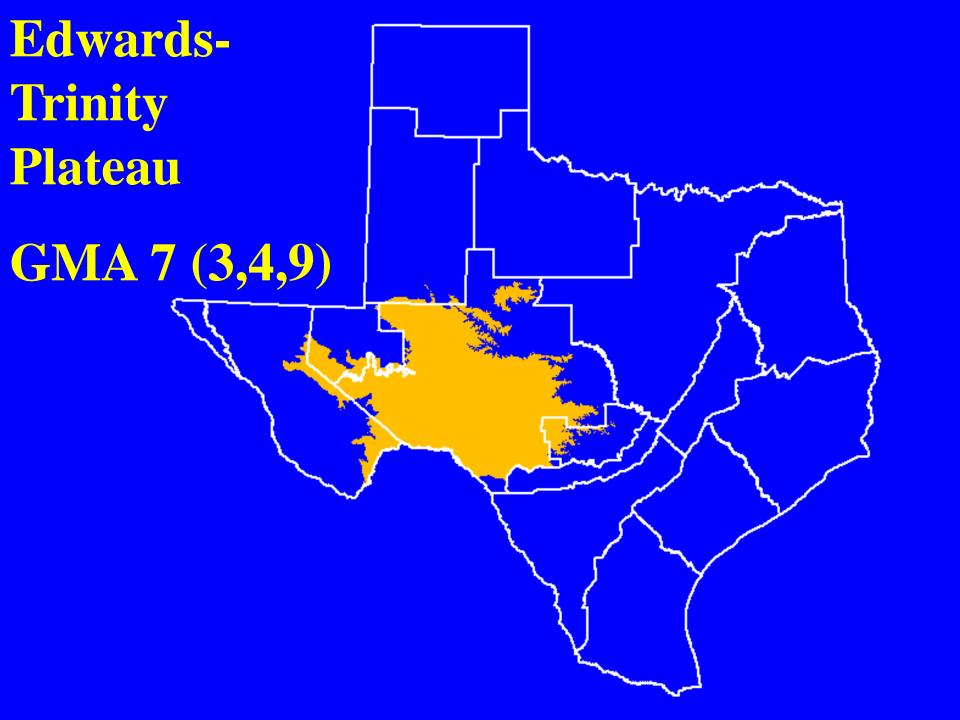


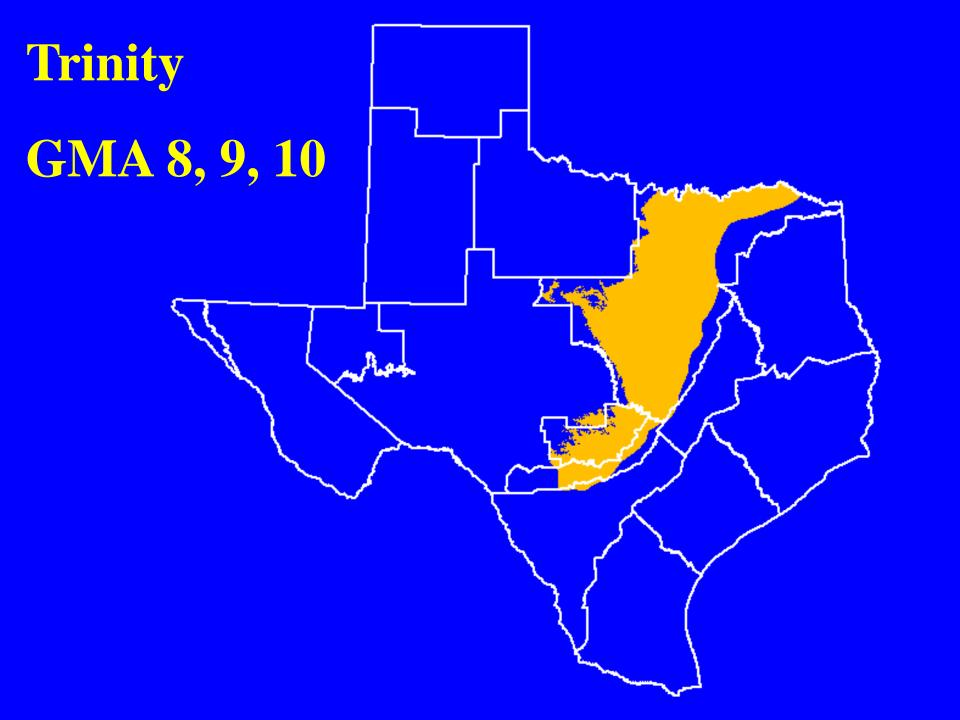


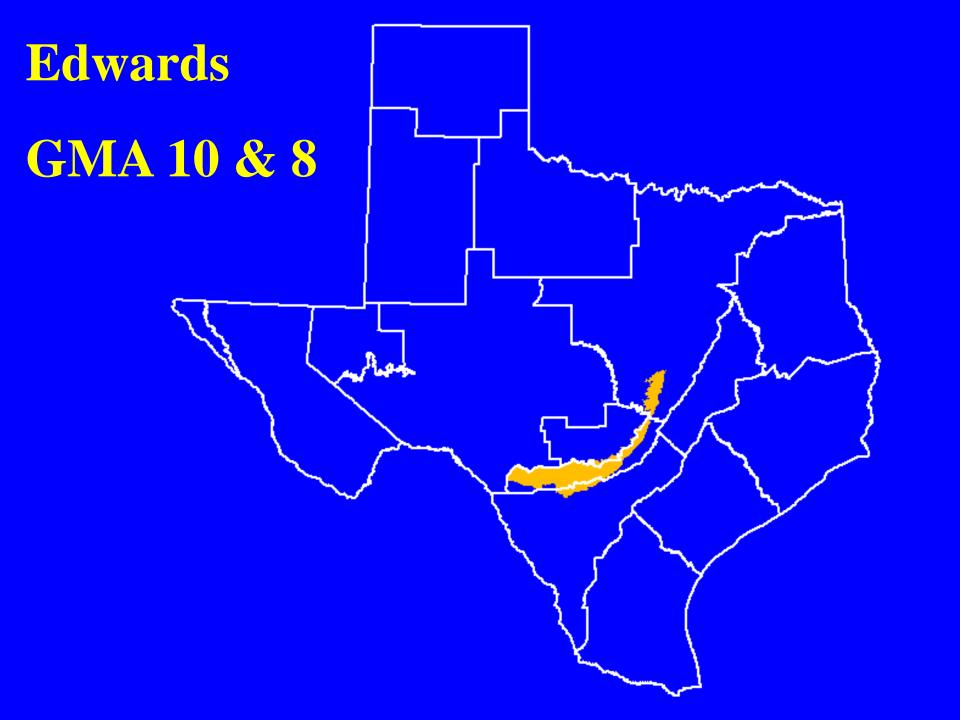




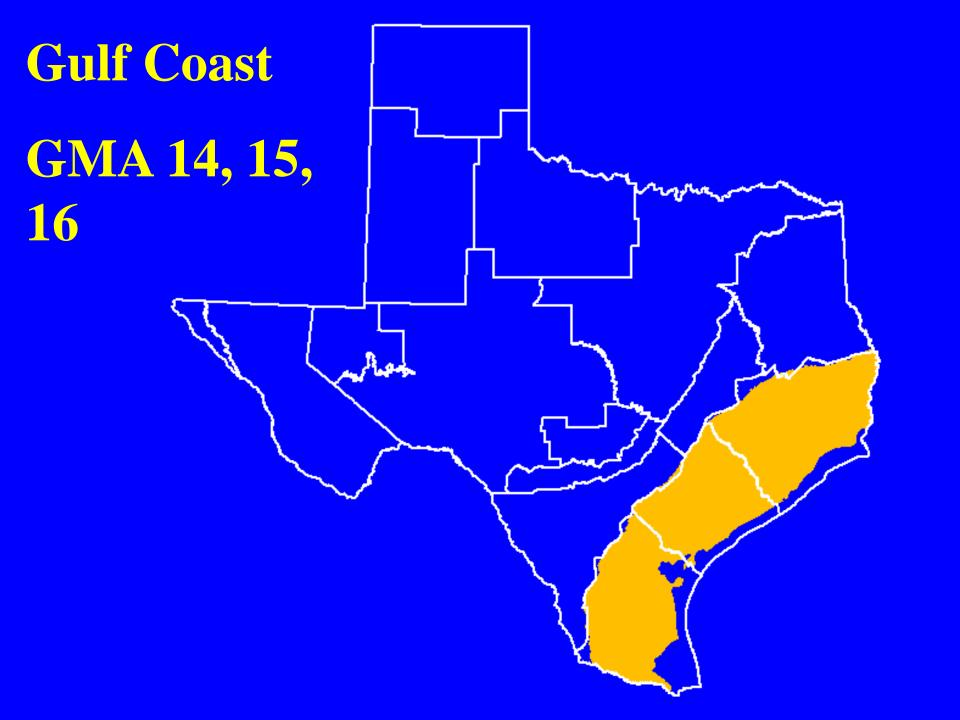


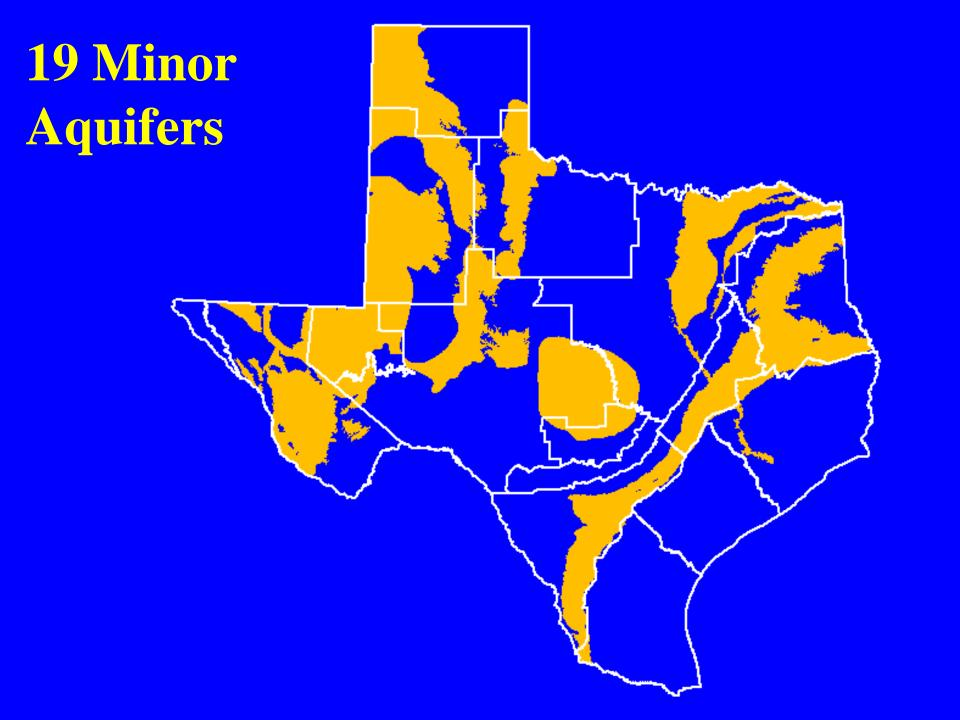










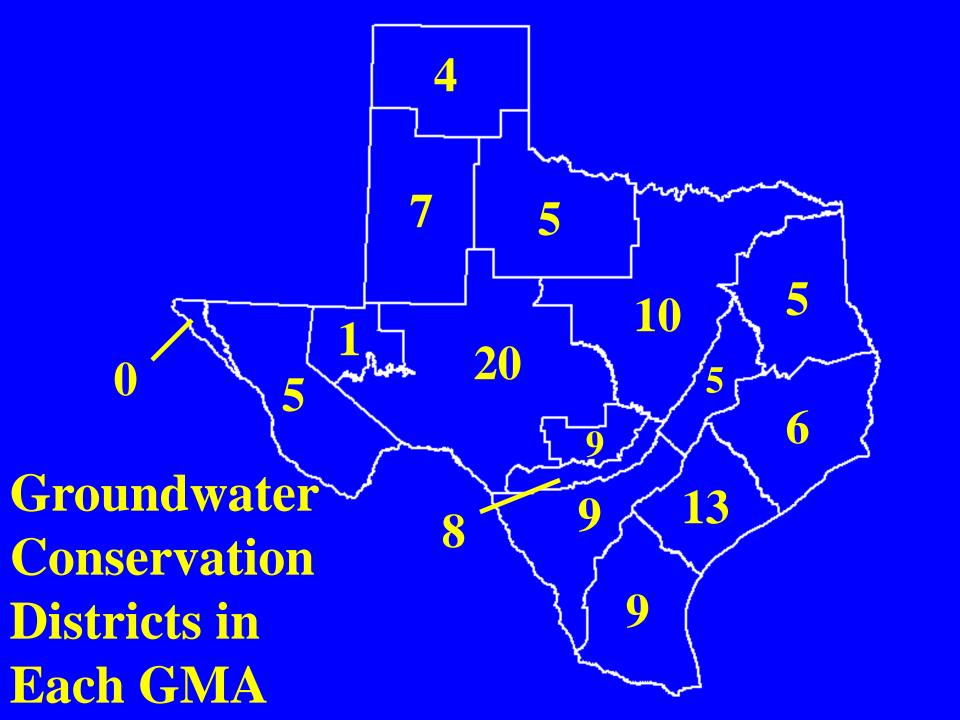


HB 1763 (2005)

- Regionalized groundwater planning
- Required annual review of management plans and accomplishments
- Required joint planning

Joint Planning

- GCDs within a GMA required to establish desired future conditions (DFC) by September 1, 2010
- Each GCD has one vote
 - 2/3 majority to adopt a DFC



Joint Planning

- Desired Future Condition (DFC)
 - Adopted by Groundwater Conservation
 Districts (GCD) within a Groundwater
 Management Area (GMA)
- Managed Available Groundwater (MAG)
 - Calculated by Texas Water Development Board
 - Pumping that will achieve a DFC

Desired Future Condition (DFC)

- Quantified conditions of groundwater resources
- Specified time or times in the future
- Broad Policy Goal
 - Drawdown
 - Spring flow
 - Storage volumes
- Updated at least every 5 years

Managed Available Groundwater (MAG)

- TWDB calculates based on DFC
 - Models
 - Water budget calculations
 - District provided data and information
- Will be included in GCD Management Plans
- To be used in permitting decisions

Groundwater Availability

= DFC + MAG

Groundwater = Policy + Science Availability

Groundwater Availability

= DFC + MAG

Groundwater Availability Models (GAMs)

- Program started in 2000 to model all aquifers in Texas
- Stakeholder involvement
- Continuous improvement of the models
- Tools for Joint Planning Process

Groundwater Modeling

- Approximations of reality
- Objective driven
- Simulate groundwater flow
 - Pumping and recharge are key inputs
 - Groundwater levels, spring flows are two examples of output

GAMs and Joint Planning Process

- 24 models developed
- One GMA has no districts (GMA 5)
 - 2 models cover GMA 5
- 22 developed models available for use in process

GAMs Used in Support of Joint Planning Process

- 18 out of 22 GAMs were used as developed
- 4 GAMs were only used as foundations for improved models
 - Dockum
 - Edwards-Trinity (Plateau) and Pecos Valley
 - Edwards BFZ (Barton Springs Segment)
 - Gulf Coast (Southern)

5 "Non-GAMs" Used in Joint Planning Process

- Developed in-house by TWDB
- 3 represent recalibrations of existing GAMs
 - Better address proposed DFCs (calibration time period, boundary conditions)
- 2 represent combined existing GAMs

Model Runs

- Simulations of changes in:
 - Groundwater pumping and/or
 - Drought conditions
- Output examples:
 - Drawdown
 - Spring Flows
 - Storage Volumes

Model Runs

- Simulations of changes in:
 - Groundwater pumping and/or
 - Drought conditions
- Output examples:
 - Drawdown
 - Spring Flows
 - Storage Volumes

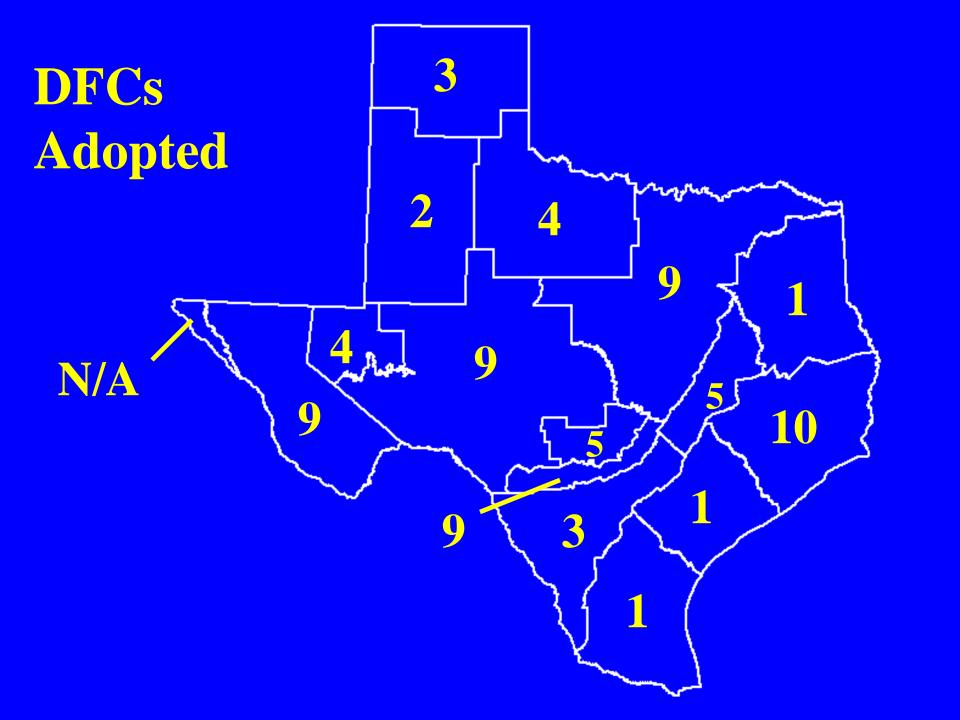
DFC

Model Runs

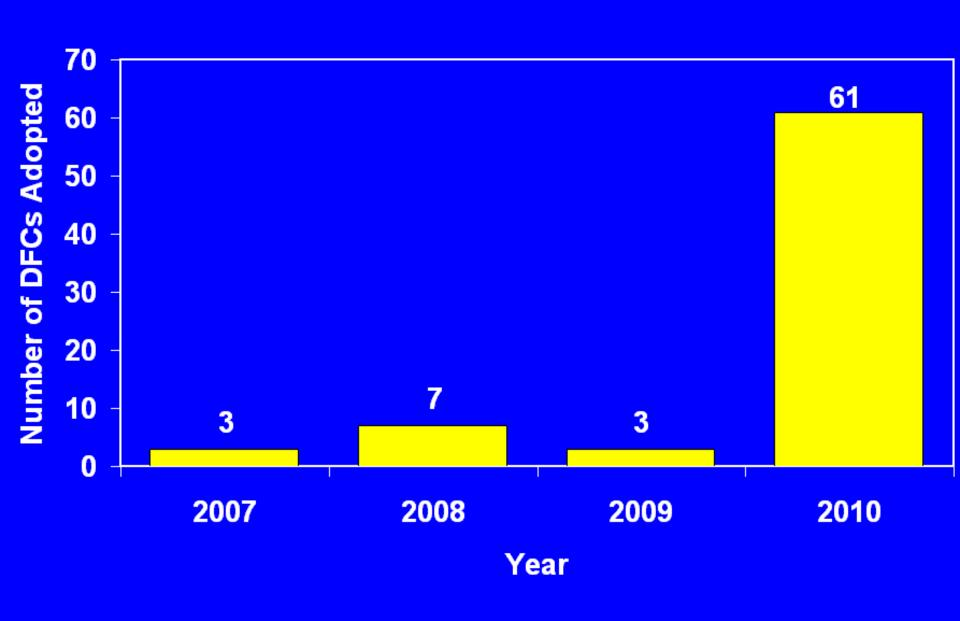
- Simulations of changes in:
 - Groundwater pumping and/or
 - Drought conditions
- Output examples:
 - Drawdown
 - Spring Flows
 - Storage Volumes

Desired Future Conditions

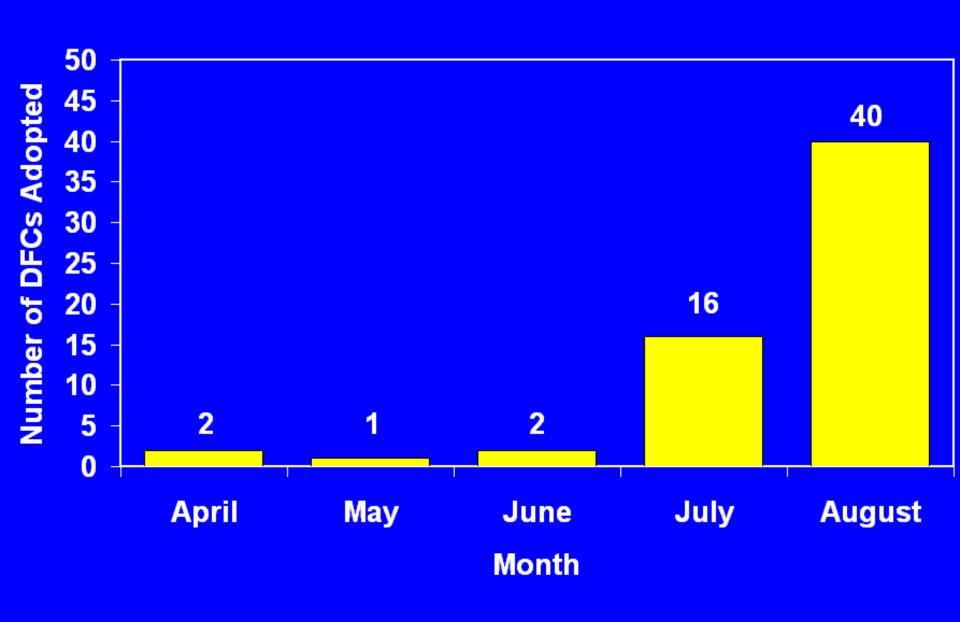
- Deadline to adopt initial DFCs was September 1, 2010
- 74 DFCs adopted
 - First = December 17, 2007
 - Last = August 30, 2010
- Submittal to TWDB complete
 - All have been found to be administratively complete



DFC Adoption Year



DFCs Adopted in 2010



Summary of DFCs

Drawdown	54
Spring Flow	3
Volume	13
Minimum Groundwater Elevation	1
Hybrid (Drawdown and Volume)	2
Hybrid (Drawdown and Spring Flow)	1
Total	74

Summary of DFCs

Groundwater Management Area (GMA)	19
County	3 9
District	8
Area	6
Hybrid (County and District)	1
Hybrid (GMA and County)	1
Total	74

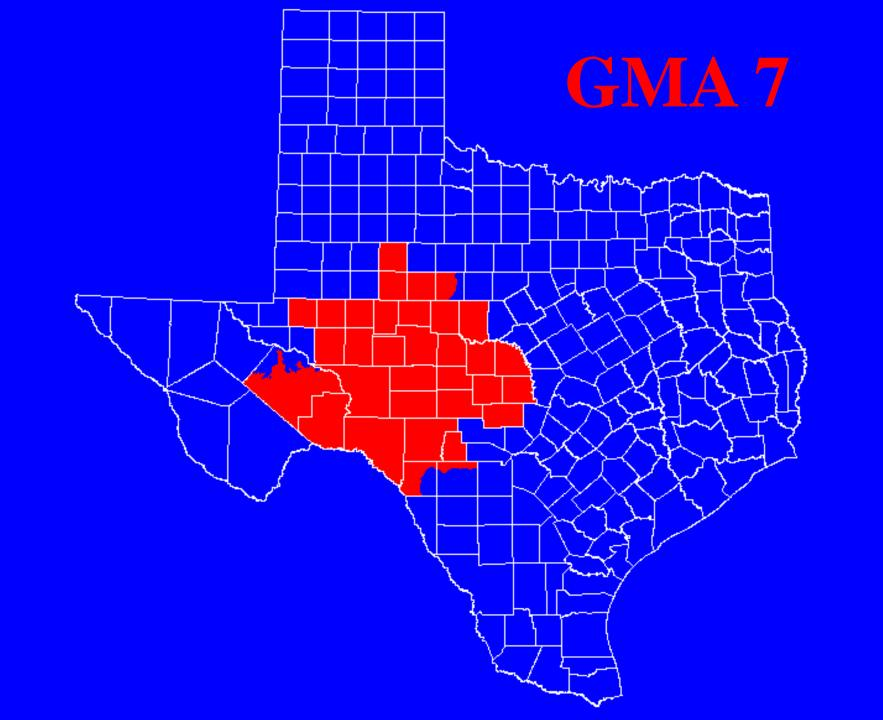
Recharge Assumption Summary

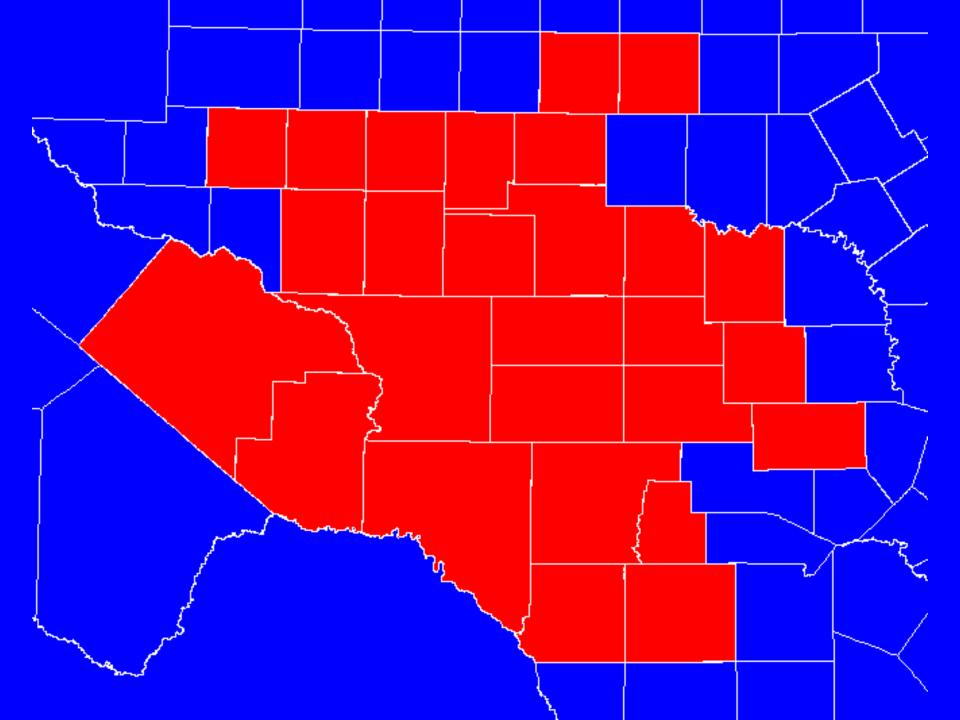
- 4 DFCs considered drought conditions
- 70 DFCs assumed "average" recharge conditions





- Edwards-Trinity (Plateau) Aquifer
- 7 feet of drawdown in 2060 (GMA 7 Average)
- Summary of how DFC was established





GMA 7 "Vision"

- Minimize drawdown in east (headwaters area)
- Provide for irrigation demands in west (significant drawdown)

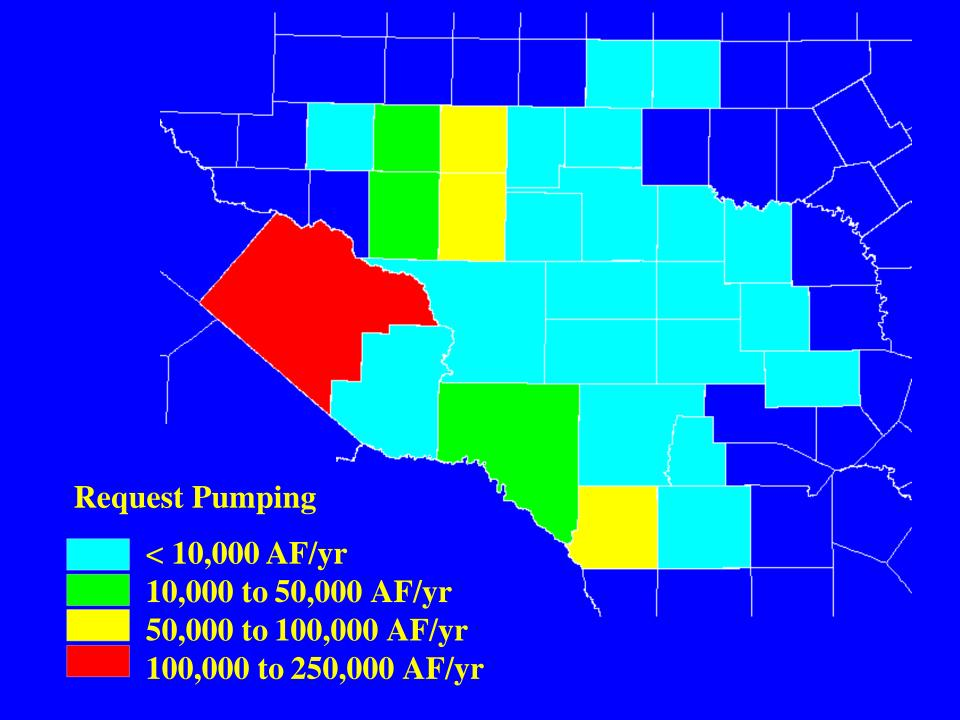
GMA 7 "Vision"

- Minimize drawdown in east (headwaters area)
- Provide for irrigation demands in west (significant drawdown)

Is this compatible?

"Request" Pumping

- County-by-county pumping (27 counties)
- Total GMA 7 "request" = 530,000 AF/yr
 - -2005 GMA 7 pumping = 400,000 AF/yr
- Assumed average recharge
- Estimate drawdown in 2060



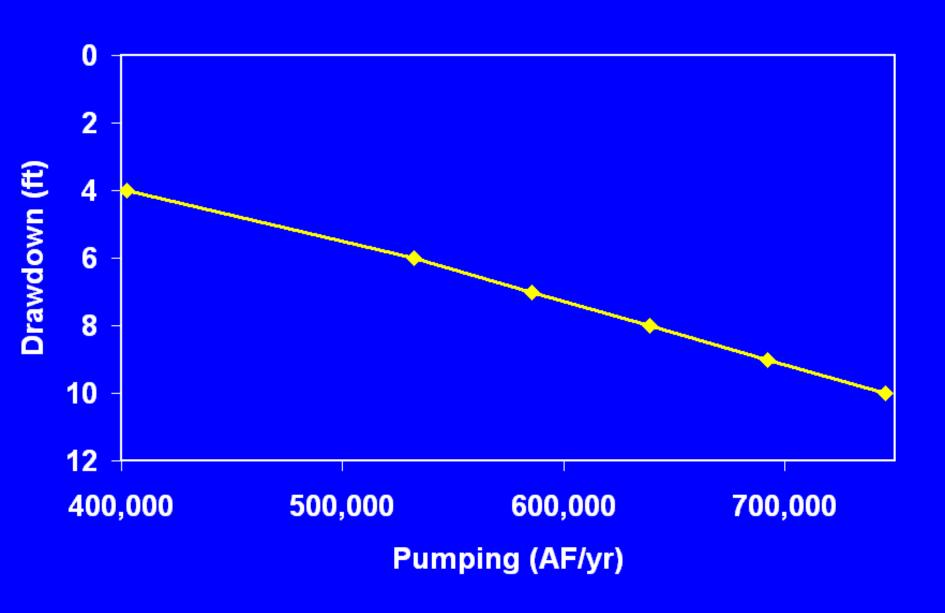
Six Initial Scenarios

- Scenario 0 (2005 Pumping)
- Scenario 1 ("Request" Pumping)
- Scenario 2 (110% of Request Pumping)
- Scenario 3 (120% of Request Pumping)
- Scenario 4 (130% of Request Pumping)
- Scenario 5 (140% of Request Pumping)

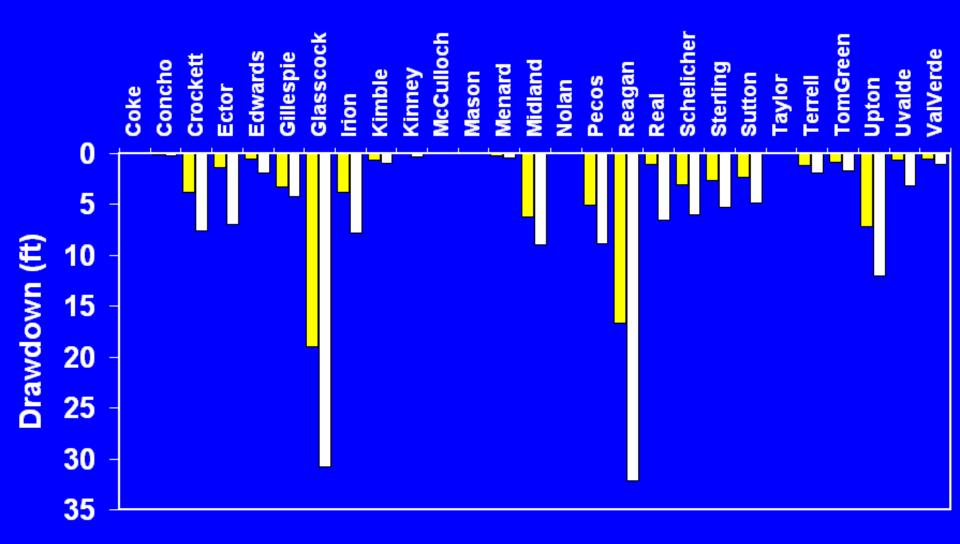
Pumping and Drawdown Summary

• Scenario 0	400,000 AF/yr	4 feet
• Scenario 1	530,000 AF/yr	6 feet
• Scenario 2	586,000 AF/yr	7 feet
• Scenario 3	639,000 AF/yr	8 feet
• Scenario 4	692,000 AF/yr	9 feet
• Scenario 5	746,000 AF/vr	10 feet

GMA 7 Drawdown in 2060



GMA 7 Drawdown by County



■ 2005 Pumping ■ Request Pumping

July 28, 2010 GMA 7 Meeting

- Discussed "request pumping" scenario
- Compare and contrast with continuation of 2005 pumping
- Compare and contrast with incremental increases
- GCD representatives developed 5 new scenarios (individual county adjustments)
 - Model runs completed at meeting

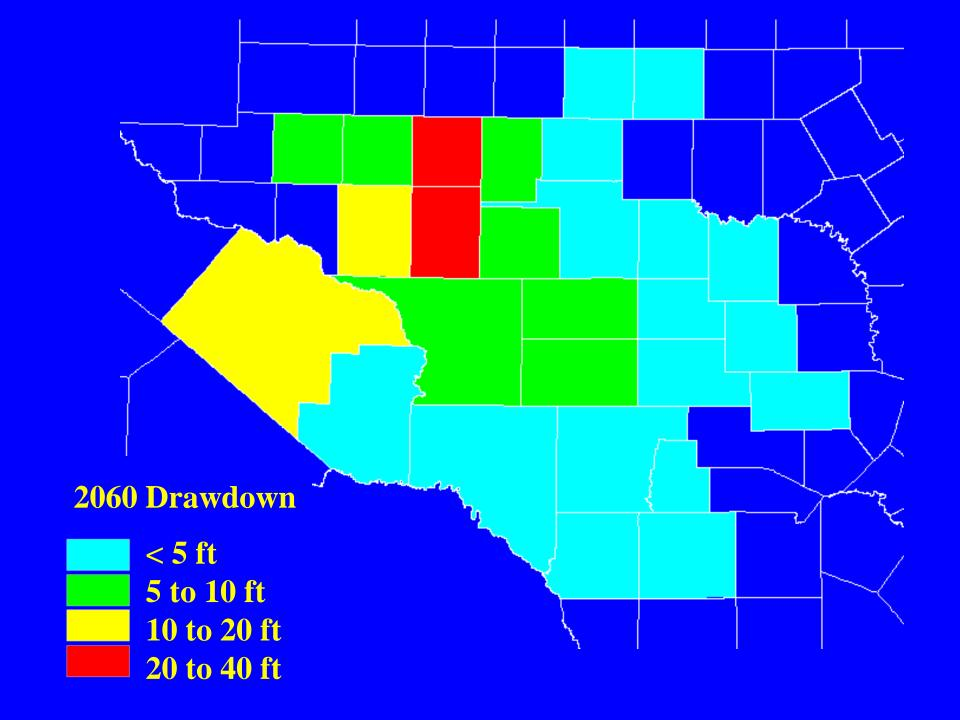
Pumping and Drawdown Summary

	•	Scenario 6	548,000 AF/yr	7 feet
--	---	------------	---------------	--------

- Scenario 8 566,000 AF/yr 7 feet
- Scenario 9 571,000 AF/yr 7 feet
- Scenario 10 571,000 AF/yr 7 feet

GMA 7 Adopted Scenario 10

- 7 feet of drawdown in 2060 (GMA Average)
- Pumping = 571,000 AF/yr
 - "Request pumping" of 530,000 AF/yr
- Met predefined "vision"



Next Steps

- TWDB developing Managed Available Groundwater values
 - Over half have been delivered in draft form
- Model improvement continuing
 - Preparing for "next" round of DFCs
- Legislative session begins January 2011
 - Potential changes to the process

Questions?

Bill Hutchison
512-463-5067
bill.hutchison@twdb.state.tx.us

